

Statistics Map

Topic/Learning objectives of exhibit:

Statistics, geography and maths

List of Materials Required:

- A3 sized board
- Paper or wooden/plastic cubes or 3D printed cubes
- Printer or 3D Printer
- Scissors
- Glue or tape

Step-by-step Construction

Estimated Time: 30 minutes

Step 1	Instructions	Picture
Set up the board and assign	By default, each geography	
colors or symbols to	is assigned to a colour.	
geographies	Cyprus is orange, Catalonia	Staffsics Map The globalish to the air of a region or county work to the fall dies of
	is red, Portugal is green,	Communication below on the grates Communication below on the grates Freedom
	Greece is blue, Attica is light	grad Mission Registra & RE. Stat is progradly to an individual Stool under the state of the state Stool code the state by any
	blue, Flemish region is	of taking the first of the firs
	yellow, Brussels - Capital	
	Region is Magenta and	
	Walloon region is turquoise.	
	If it is not convenient to use	
	colours, you can assign and	
	note symbols instead.	





Step 2

Prepare the material for blocks

Instructions

In total you should print, draw or construct eight (8) 1x1 blocks (1% each), eight (8) 2x1 blocks (2% each), eight (8) 2x2 blocks (4% each) and fifteen (15) 1x5 blocks (5% each).

Portugal should have four 1x5 blocks.

Cyprus should have one 2x1 block and one 2x2 block.
Catalonia has two 1x5 blocks, one 1x1 block and one 2x1 block.

The Flemish Region has two 2x2 blocks.


The Walloon region has one 1x5 block.

Brussels has one 1x1 block. Greece has one 2x2 block, three 2x1 blocks, and two 1x1 blocks. Attica has two 2x2 blocks and one 1x1 block.

The rest are white or unassigned (six 1x5, three 1x1, two 2x2, three 2x1).


If you opt for the paper version, make sure to cut out the shape, fold and use tape or glue where the wings Picture

1x1 block





2x1 block

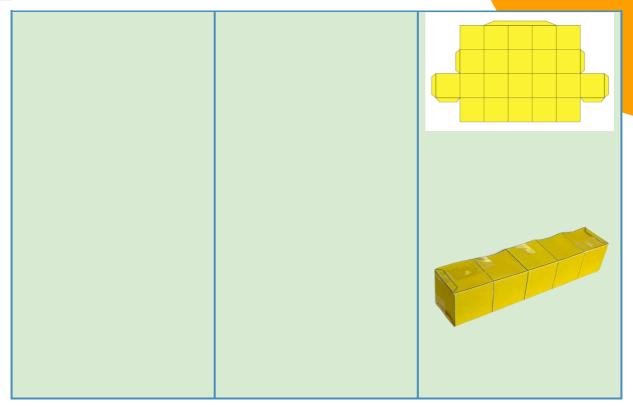






connect to the adjacent side of the block. The ideal size for the A3 grid is 2.6 cm per side of block 2x2 block 1x5 block





Observations

The number of coloured blocks per geography is random. When the percentage of the population exceeds the number of assigned blocks, the user is expected to use white blocks.

It is very important to remember that each selected item has a specific value in %.

Be aware that Attica is the only geography within a broader geography within the framework of our puzzle.

The borders of the initial grid will help you start filling the board with blocks. To improve visualization of the initial board, you can view the table below.

